Exhibit 1 Unmanned Aircraft Regulations Shoreline Highway & Fort Funston



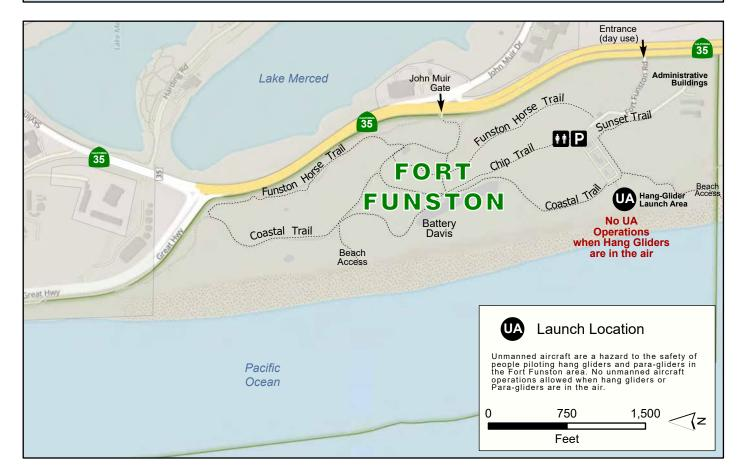
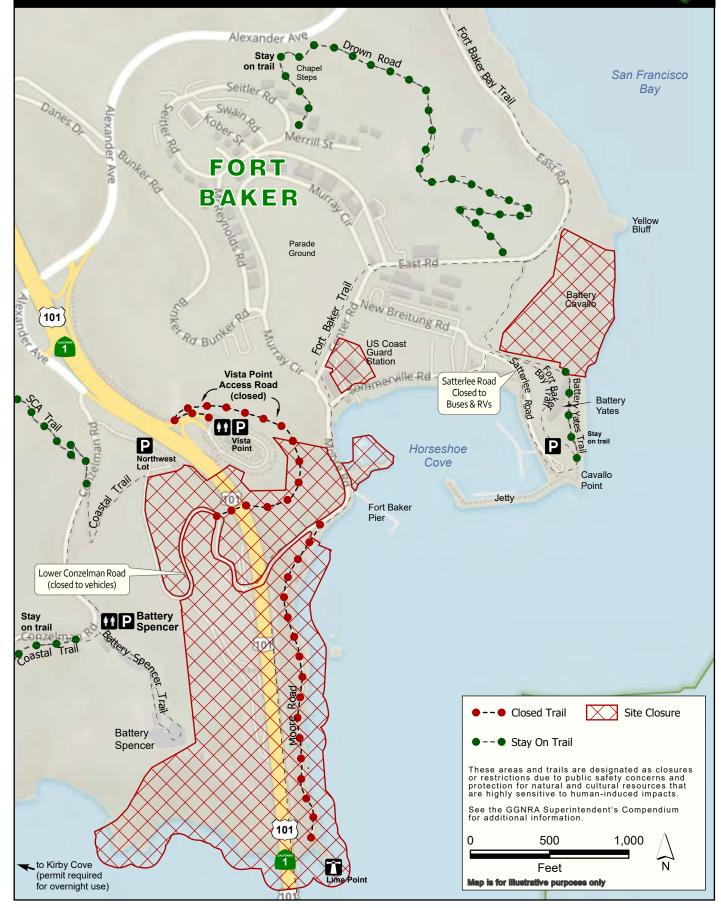


Exhibit 2 Site Closures and Trail Restrictions Fort Baker





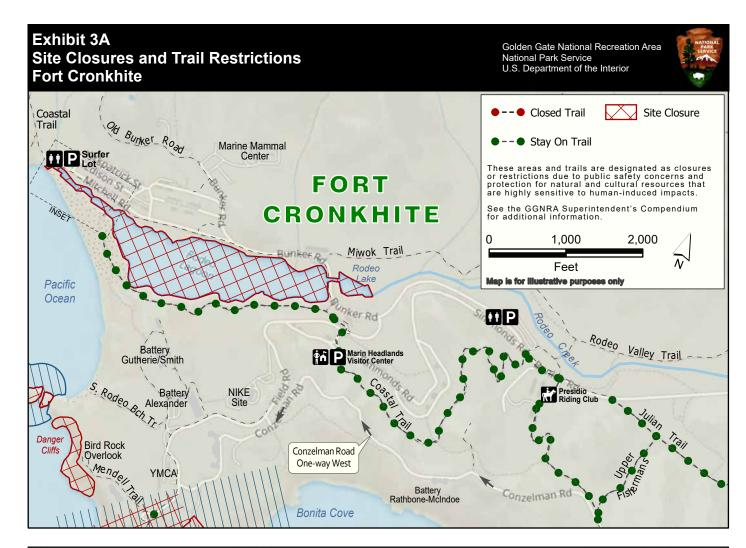




Exhibit 3B Site Closures and Trail Restrictions Rodeo Valley



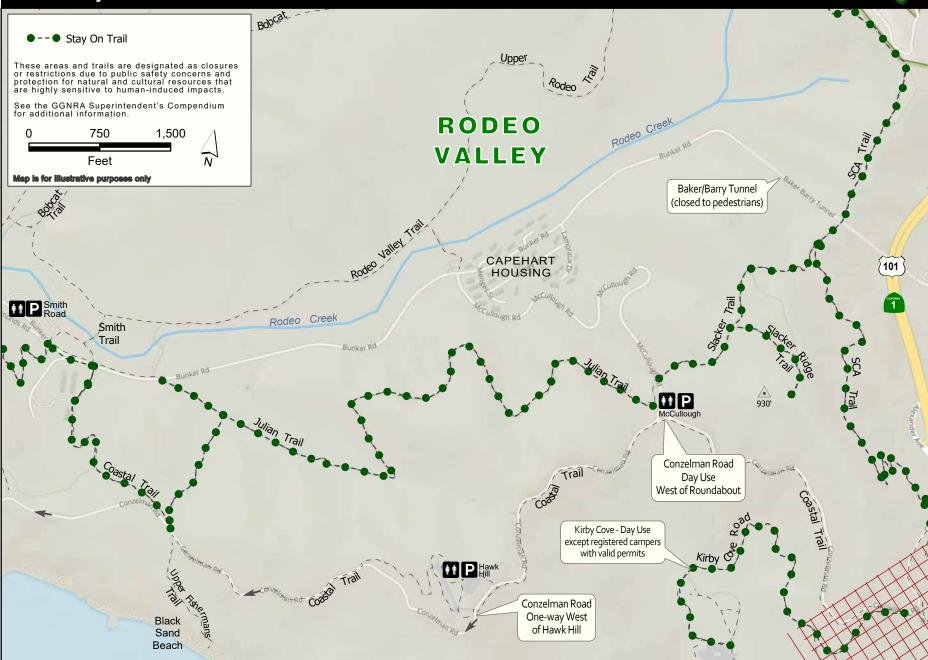
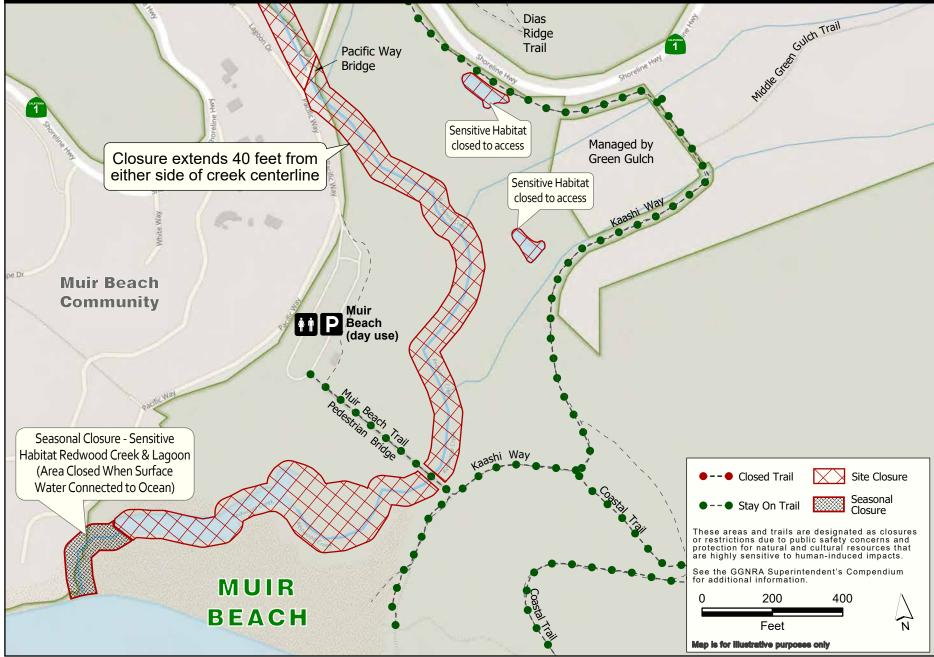




Exhibit 4B Site Closures and Trail Restrictions Muir Beach and Redwood Creek Detail





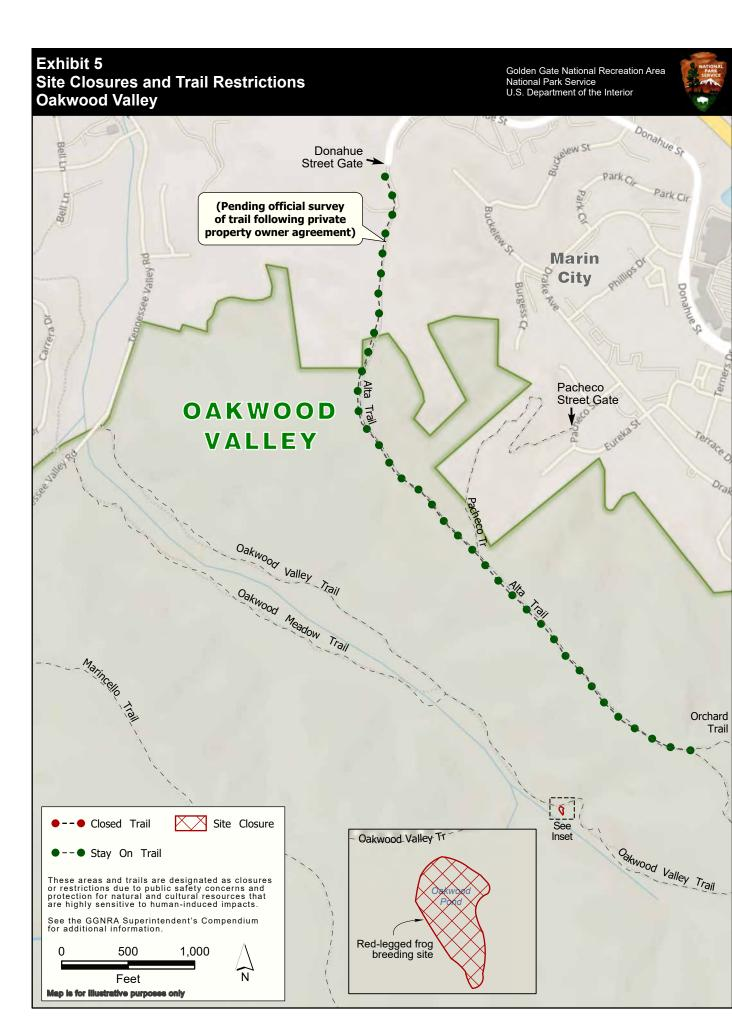
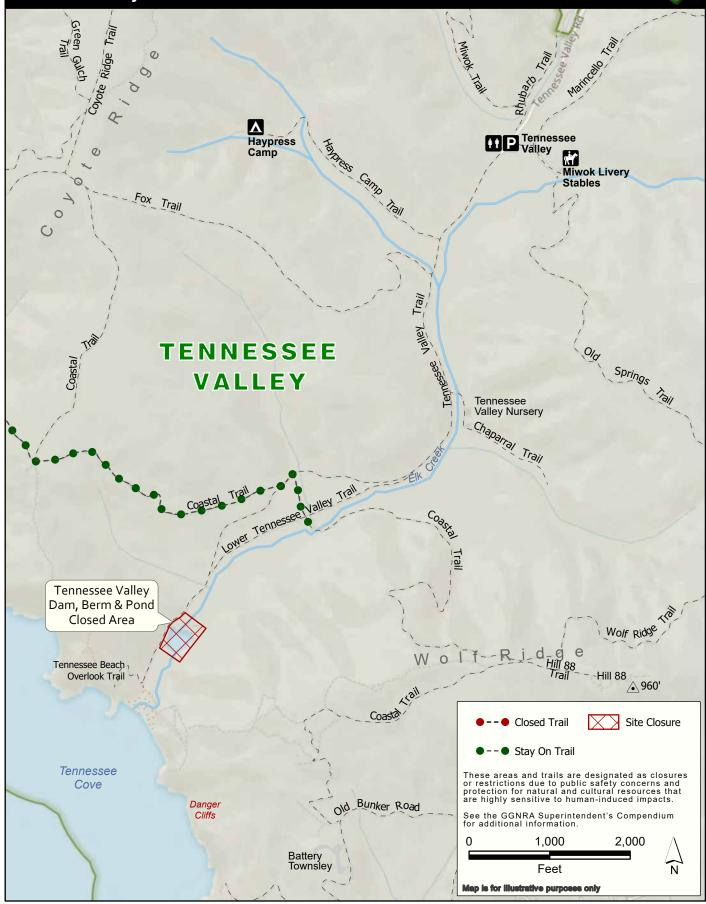


Exhibit 6 Site Closures and Trail Restrictions Point Bonita



Exhibit 7 Site Closures and Trail Restrictions Tennessee Valley





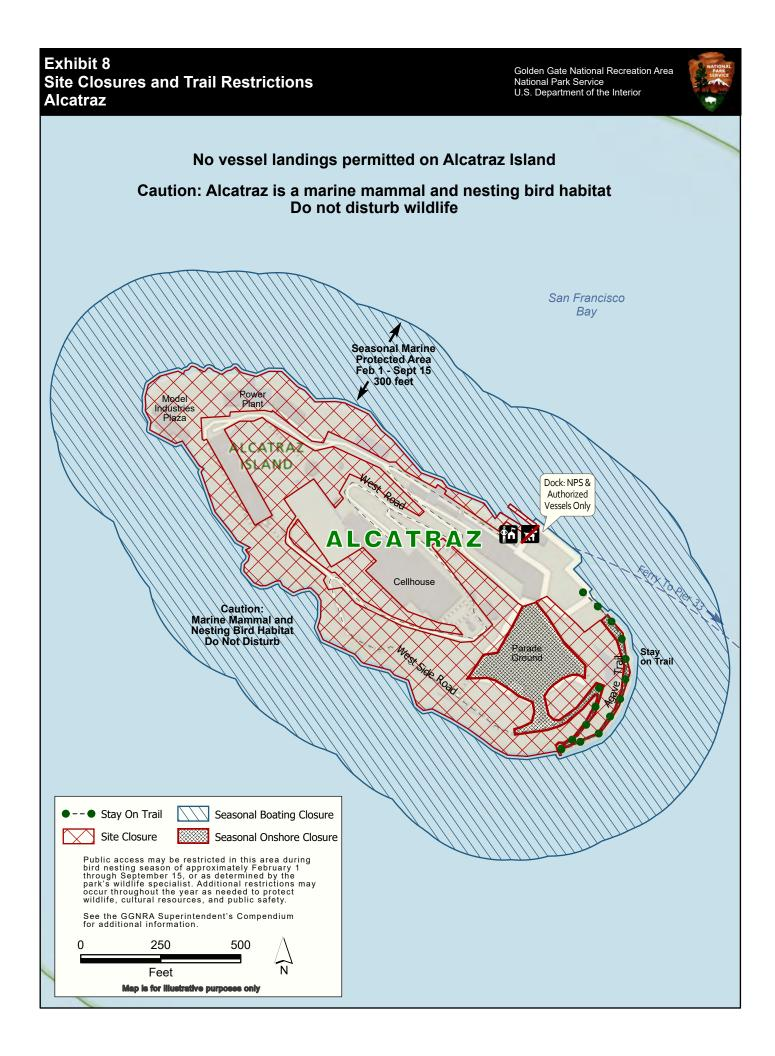
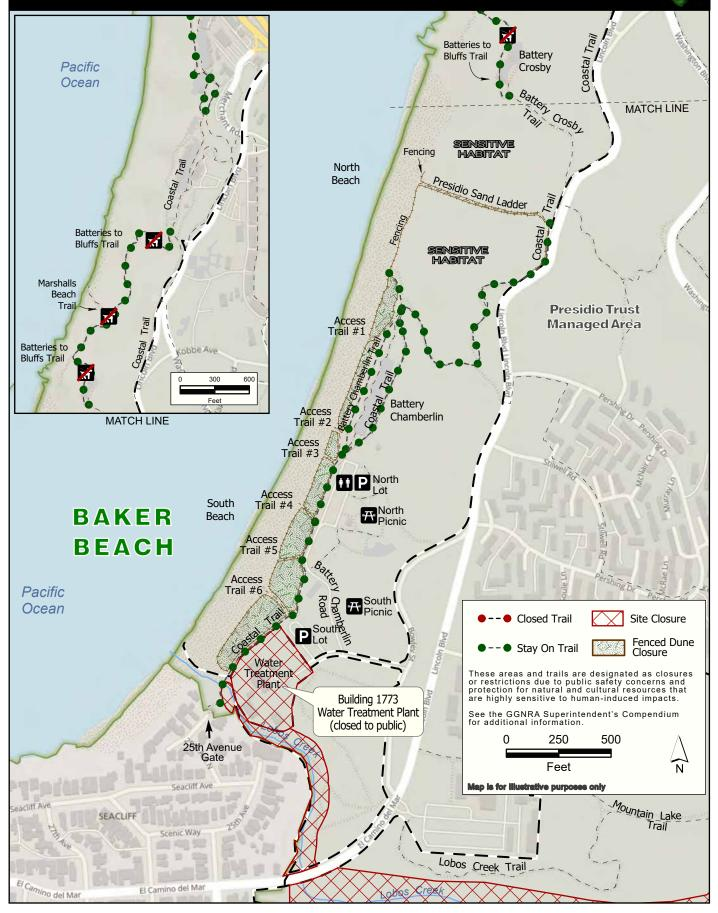


Exhibit 9A Site Closures and Trail Restrictions Baker Beach



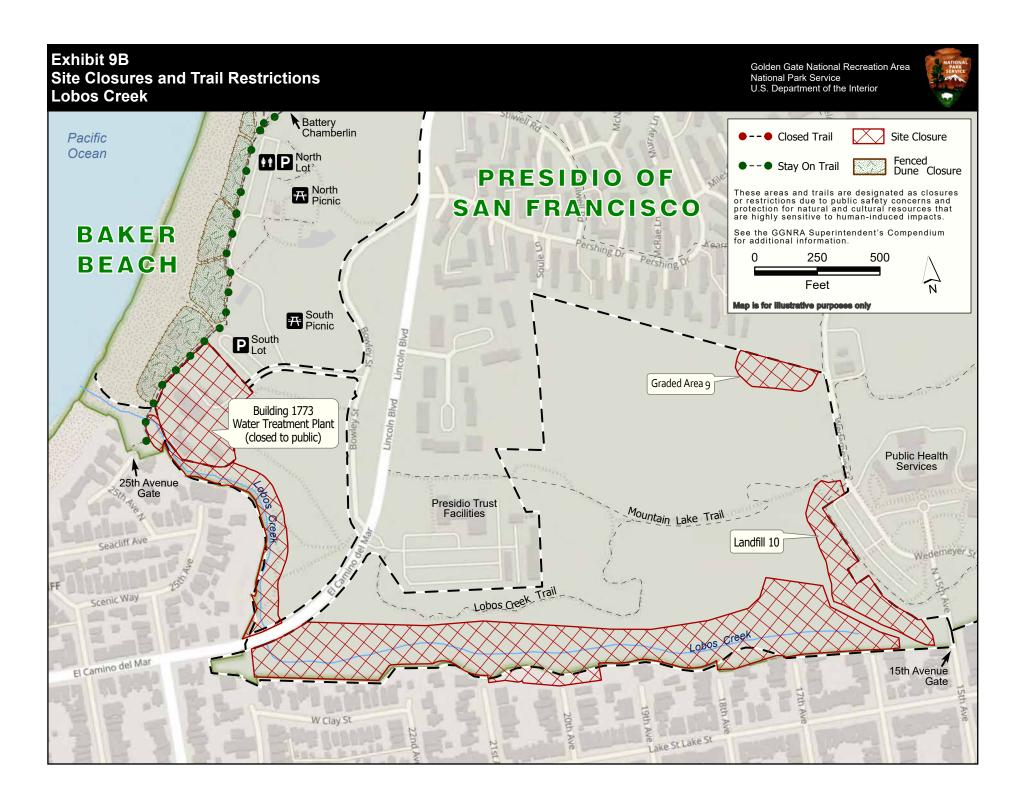
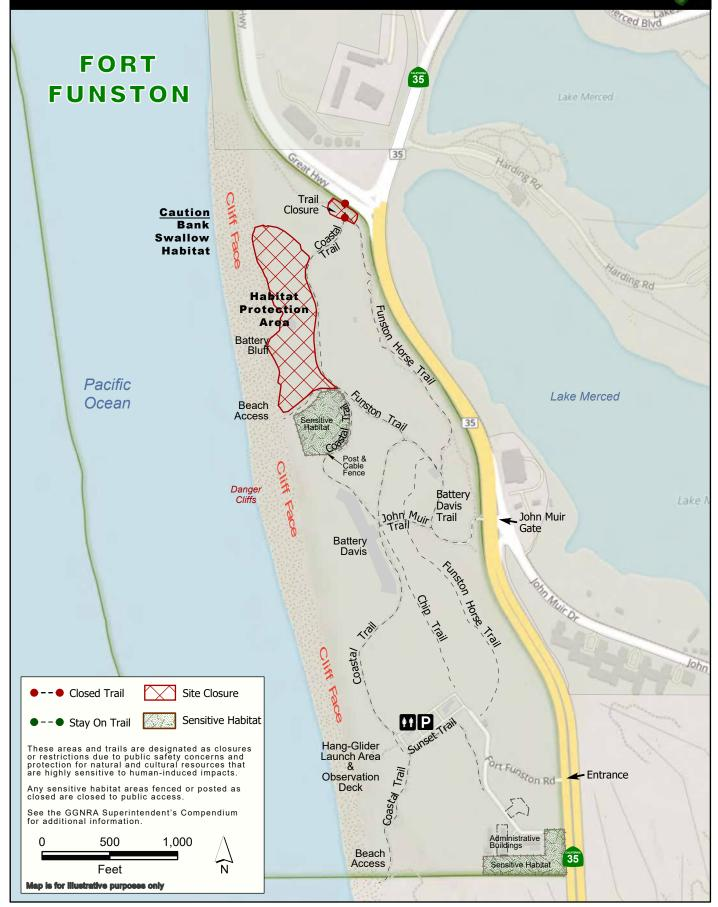


Exhibit 10 Site Closures and Trail Restrictions Fort Funston



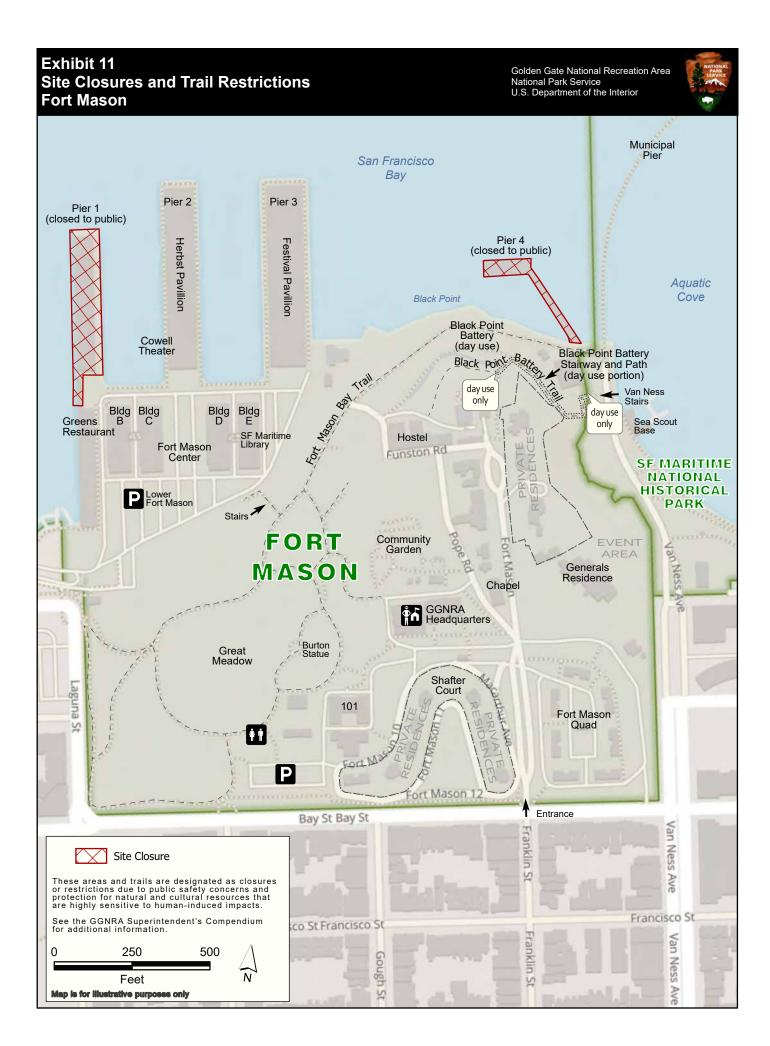




Exhibit 13 Site Closures and Trail Restrictions Lands End



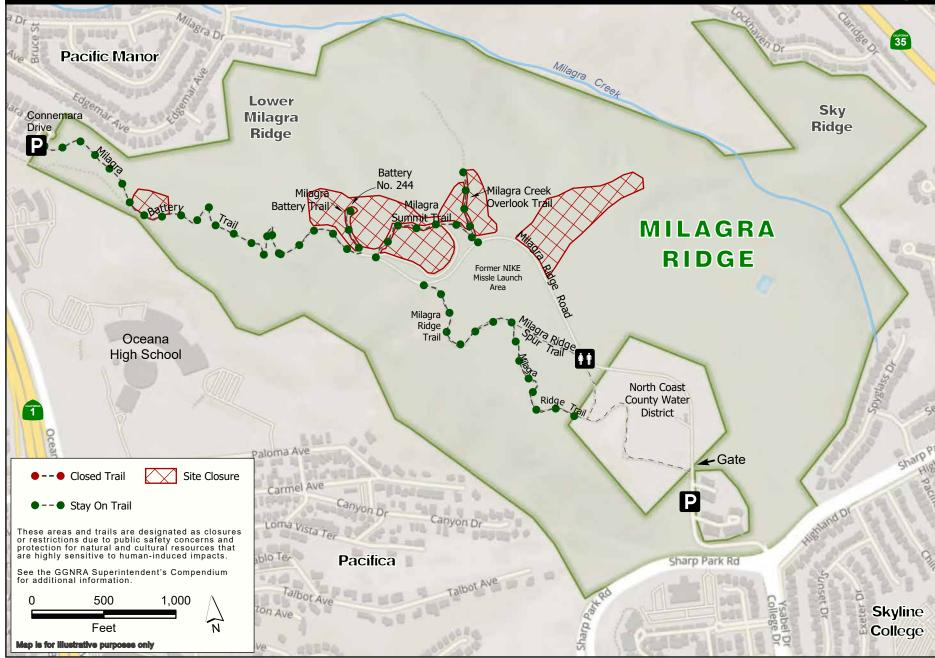
Exhibit 14 Site Closures and Trail Restrictions Crissy Field

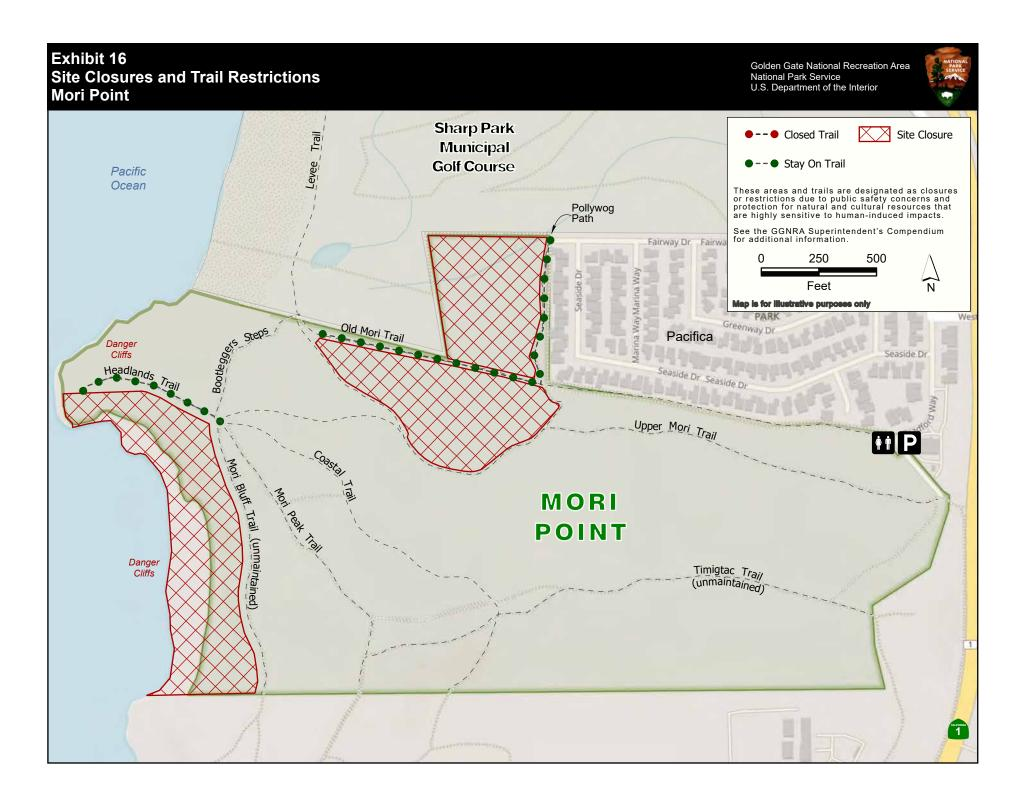


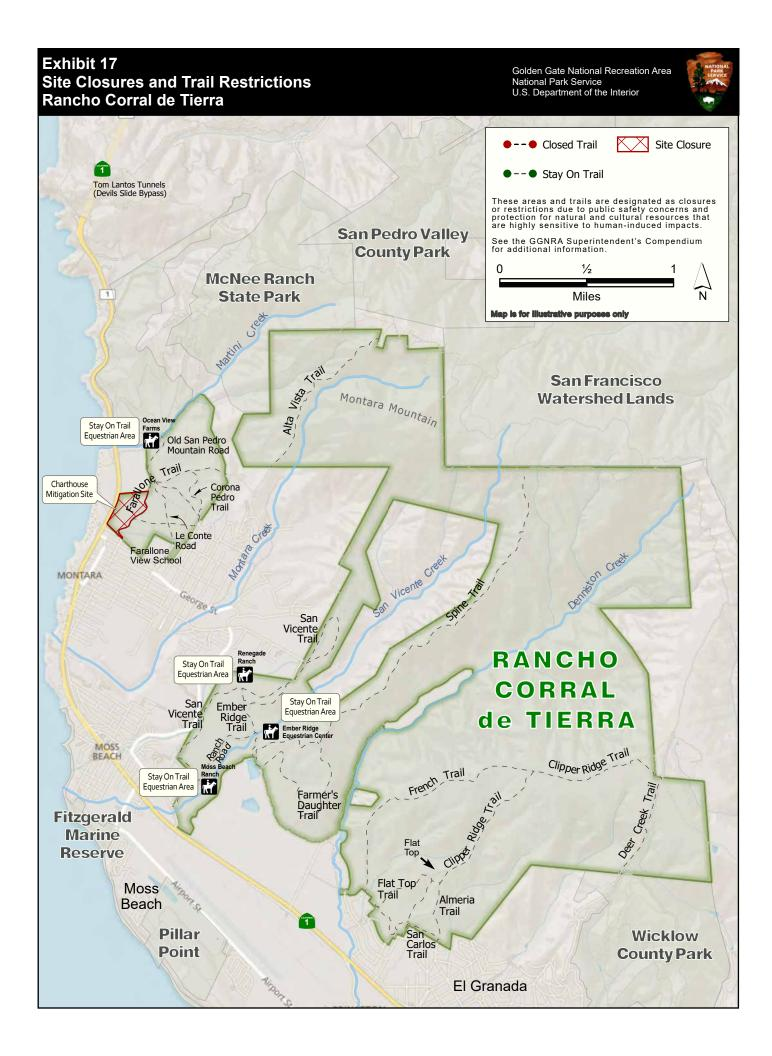


Exhibit 15 Site Closures and Trail Restrictions Milagra Ridge









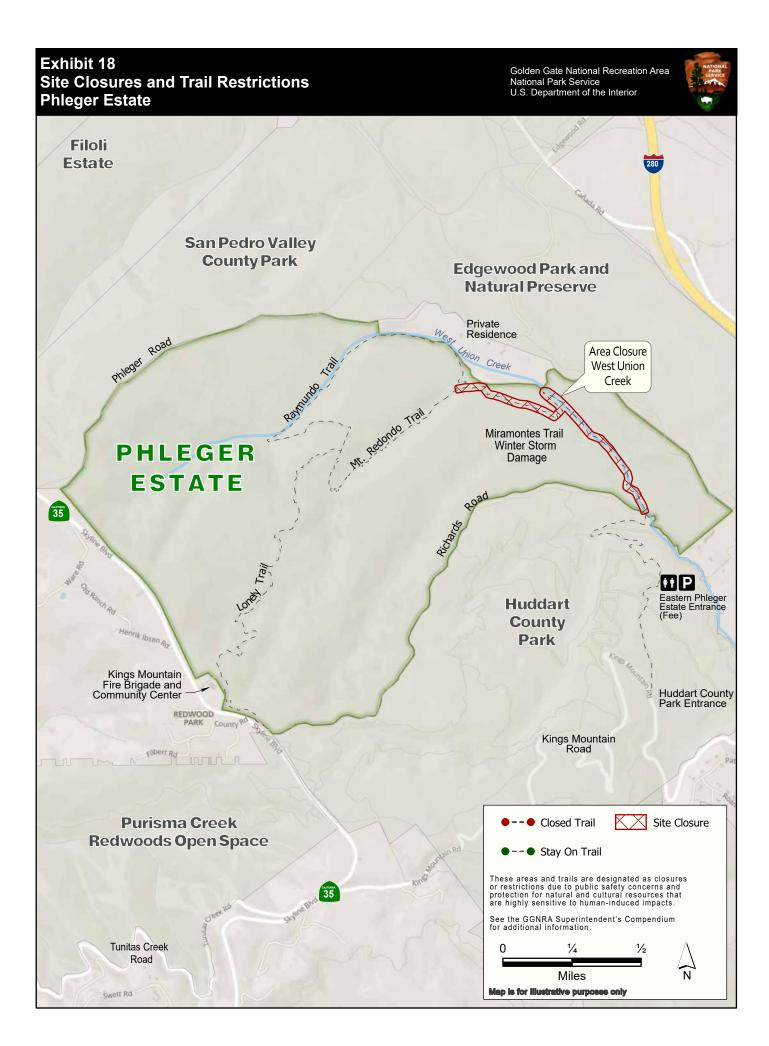


Exhibit 19 Trail Restrictions Sweeney Ridge

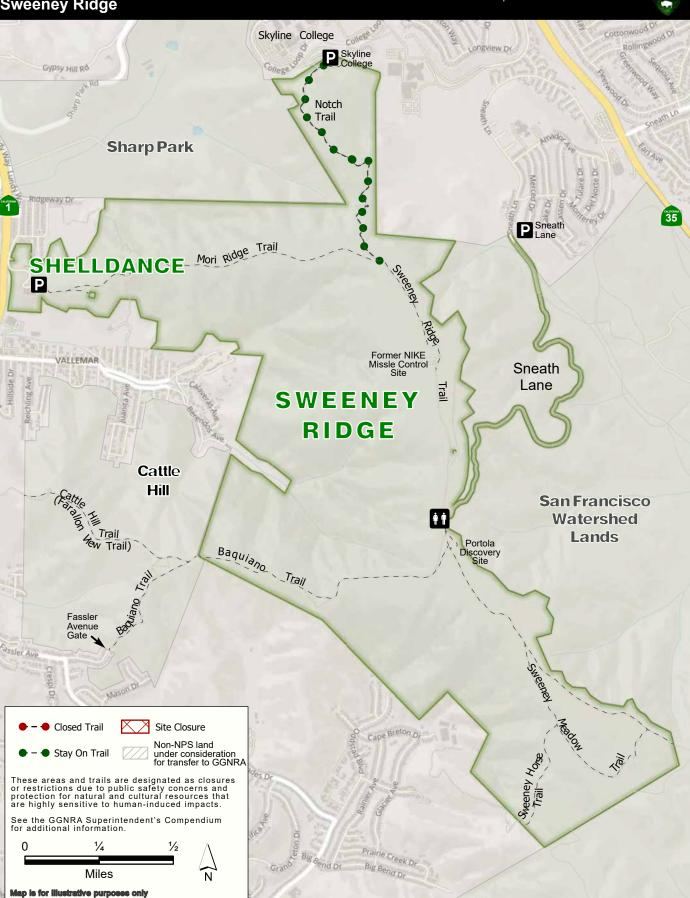


Exhibit 20 Permitted Beach Fire Area Ocean Beach

Pacific

Ocean



Uncoin Way

Linco




Exhibit 21 Wildlife Protection Areas Crissy Field & Ocean Beach





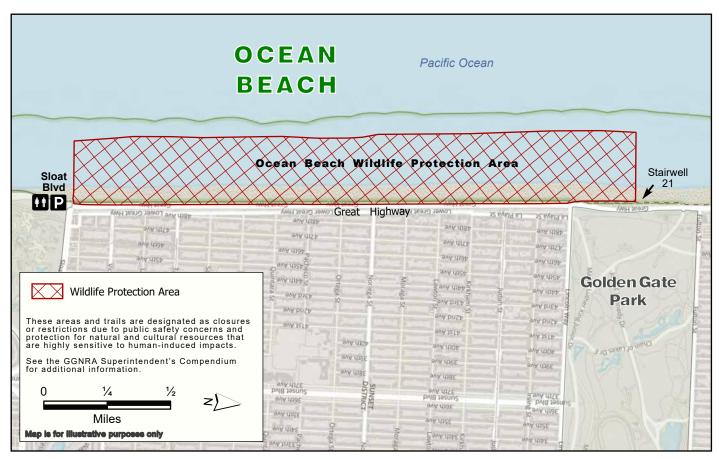


Exhibit 22 Regulations for Pet Management Rodeo Beach





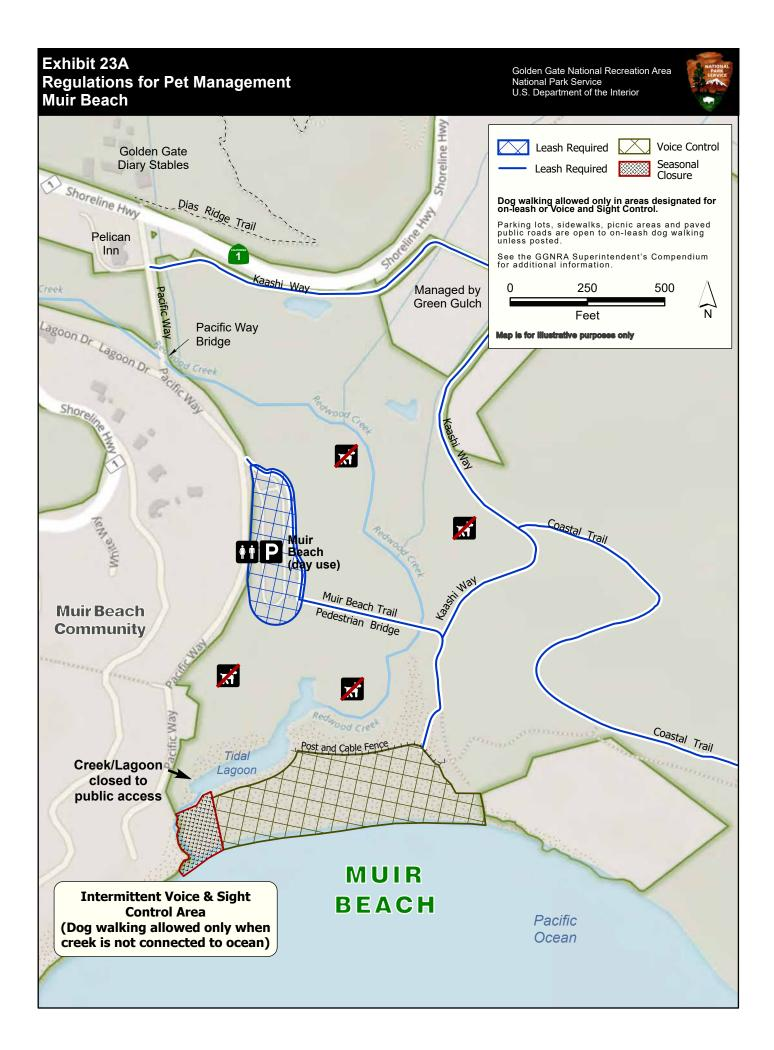


Exhibit 23B Regulations for Pet Management Redwood Creek



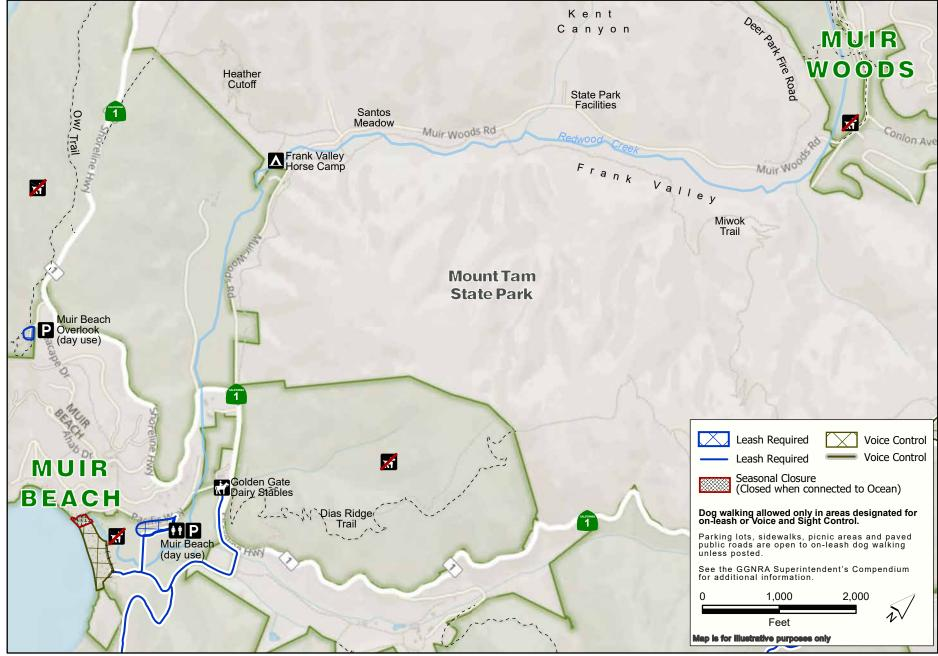


Exhibit 24 Regulations for Pet Management Oakwood Valley



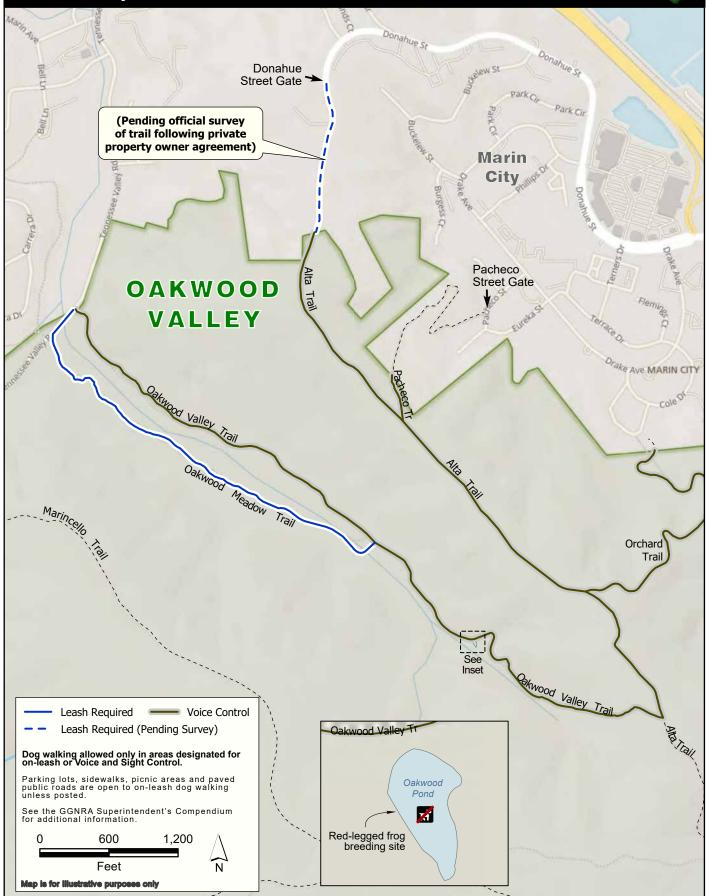


Exhibit 25 Regulations for Pet Management Homestead Valley



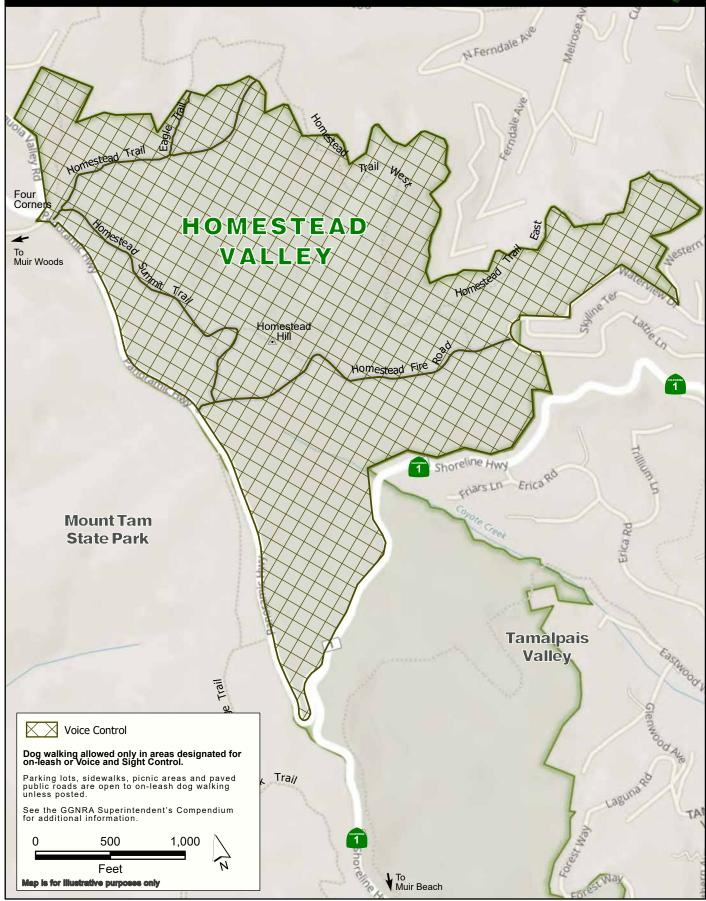
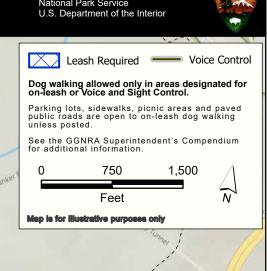


Exhibit 26A Regulations for Pet Management Rodeo Valley

Bobçat ---



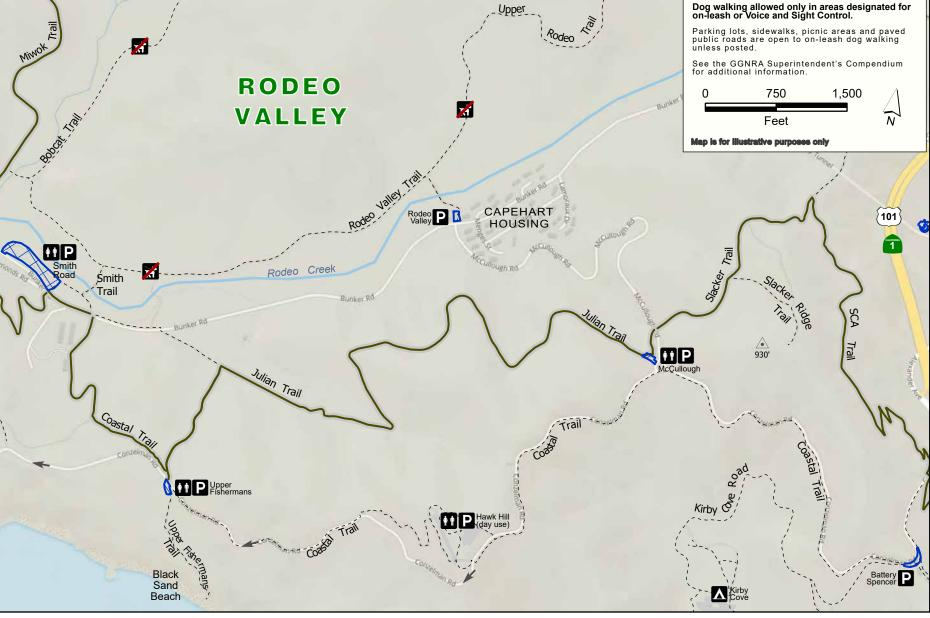


Exhibit 26B Regulations for Pet Management Marin Headlands



Golden Gate National Recreation Area

National Park Service U.S. Department of the Interior Exhibit 27 Regulations for Pet Management Baker Beach

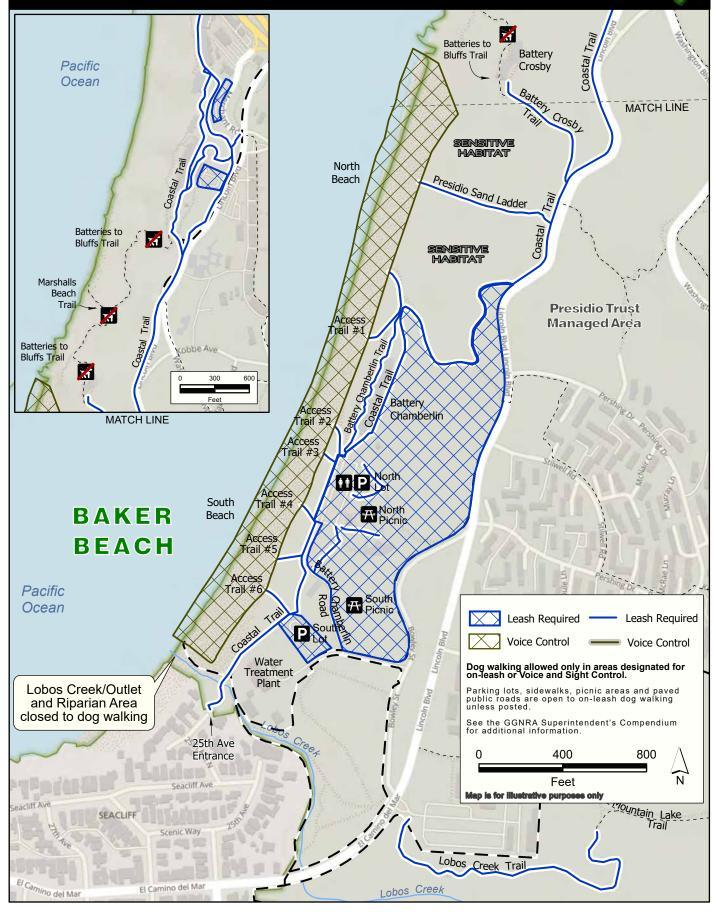


Exhibit 28A Regulations for Pet Management Crissy Field West





Exhibit 28B Regulations for Pet Management Crissy Field East





Exhibit 29 Regulations for Pet Management Fort Funston

Golden Gate National Recreation Area National Park Service U.S. Department of the Interior

FORT 3 FUNSTON 35 5 7.1 Trail 35 Closure Caution GGNPC 7 NPS Ranger Office Bank Swallow Nursery Habitat Restored Habitat Pacific Habitat Ocean Protection Unston Area Battery X unston. Beach Ta Trail Access Sensitive Habitat 35 Post & Dan Battery Cli Davis John Muir John Muir Trail ral Gate Battery Davis FullSton fore Mulic Di Tial Asta Johr Voice Control — Voice Control H P Dog walking allowed only in areas designated for on-leash or Voice and Sight Control. Hang-Gilder aunch Area Observation Parking lots, sidewalks, picnic areas and paved public roads are open to on-leash dog walking unless posted. Entrance ē Any sensitive habitat areas fenced or posted as closed are closed to public access. Deck Coas See the GGNRA Superintendent's Compendium for additional information. 7.4 0 500 1,000 Beach 35 Restored Habitat Access Feet Map is for illustrative purposes only

Exhibit 30 Regulations for Pet Management Lands End





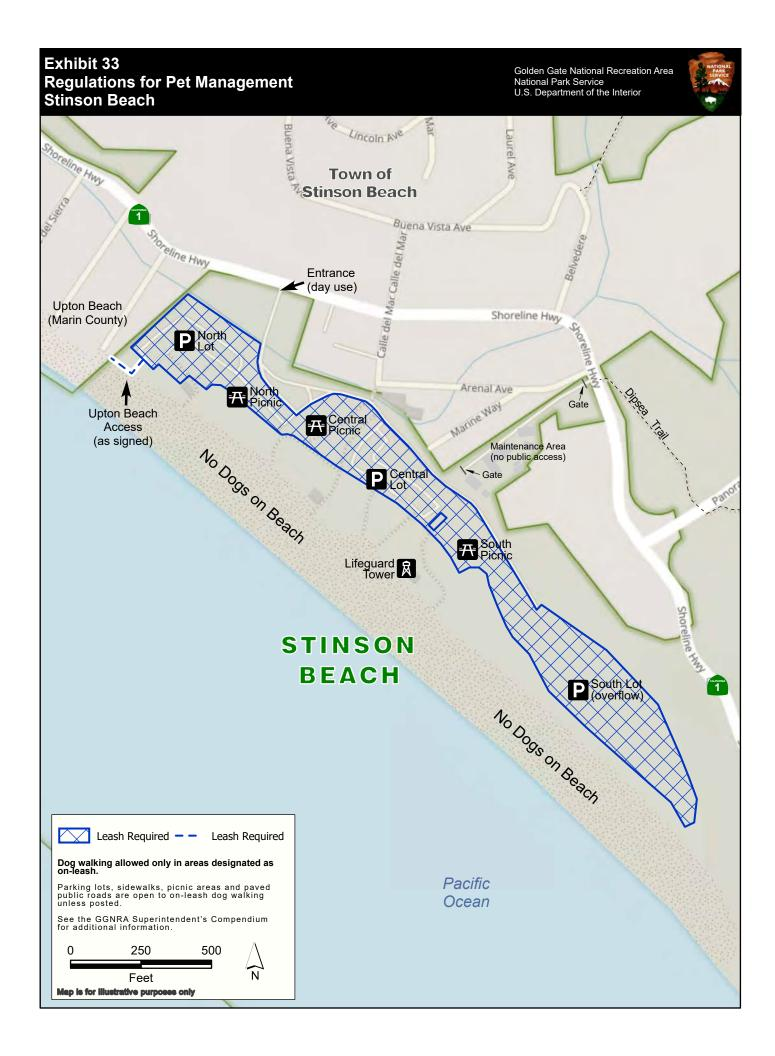


Exhibit 34 Regulations for Pet Management Fort Point





Exhibit 35 Regulations for Pet Management Fort Mason

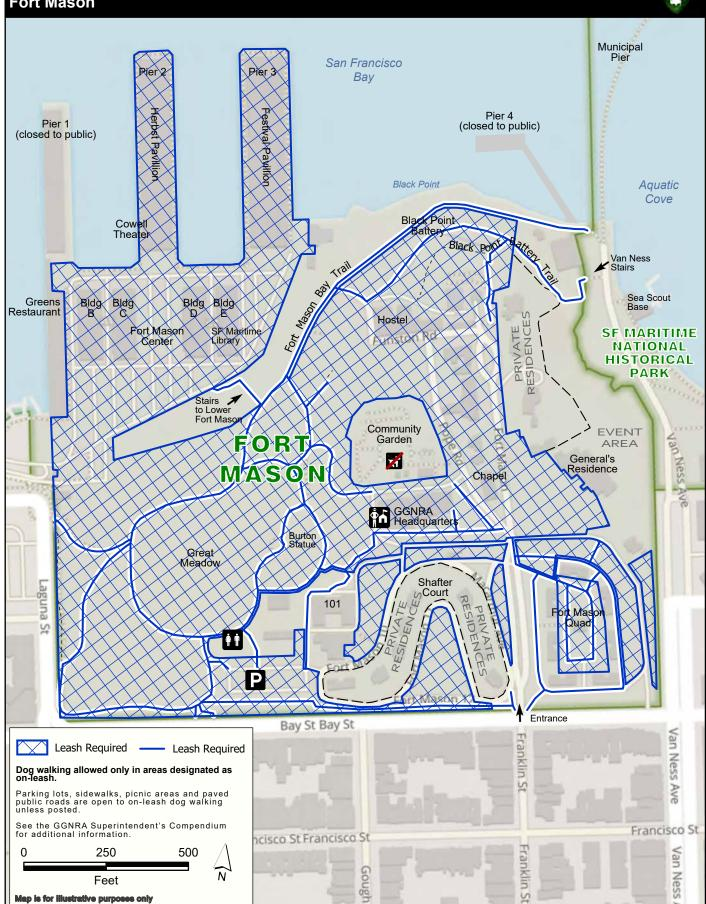


Exhibit 36 Regulations for Pet Management Sweeney Ridge



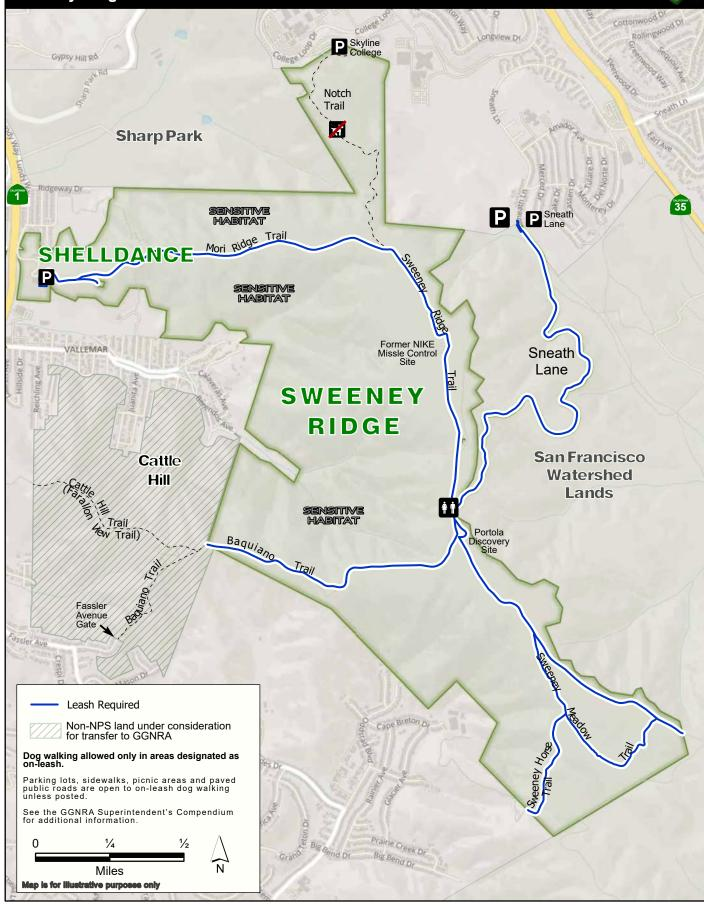
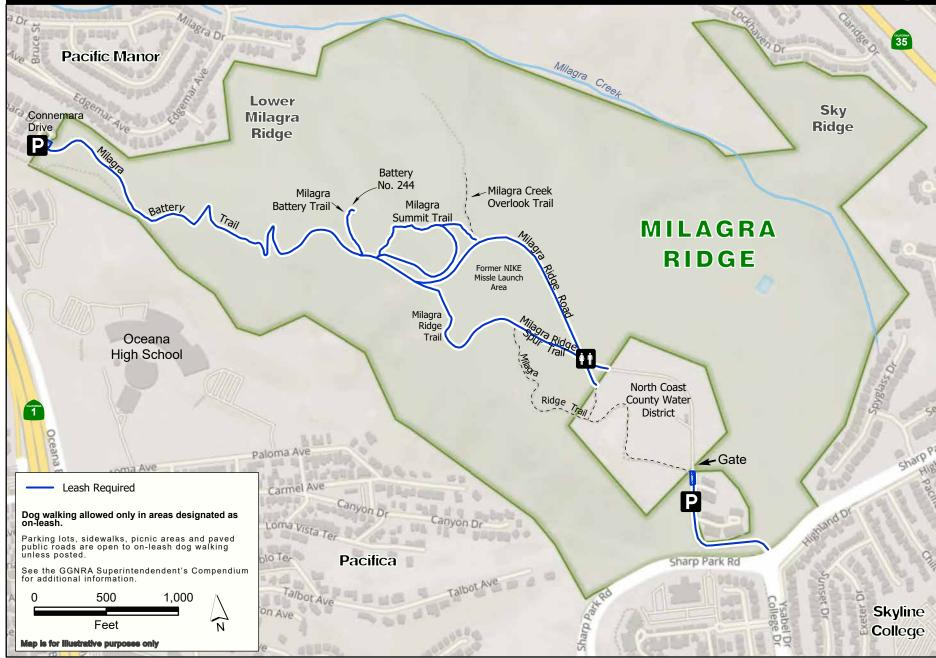


Exhibit 37 Regulations for Pet Management Milagra Ridge





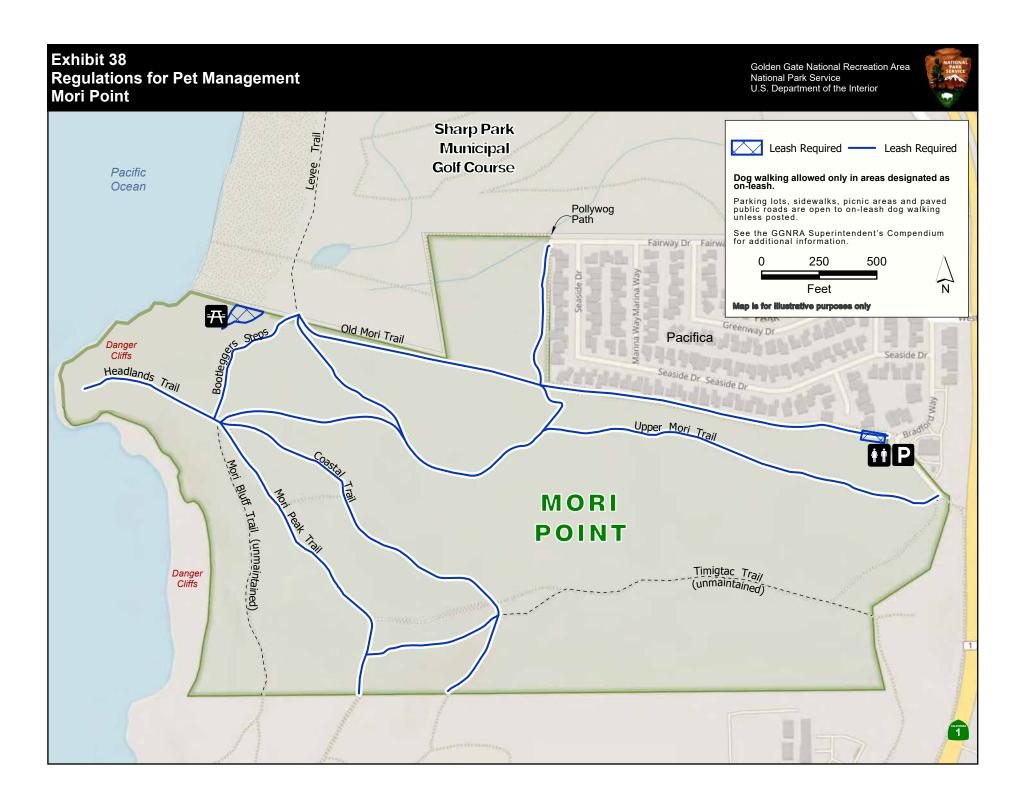


Exhibit 39 Regulations for Pet Management Rancho Corral de Tierra



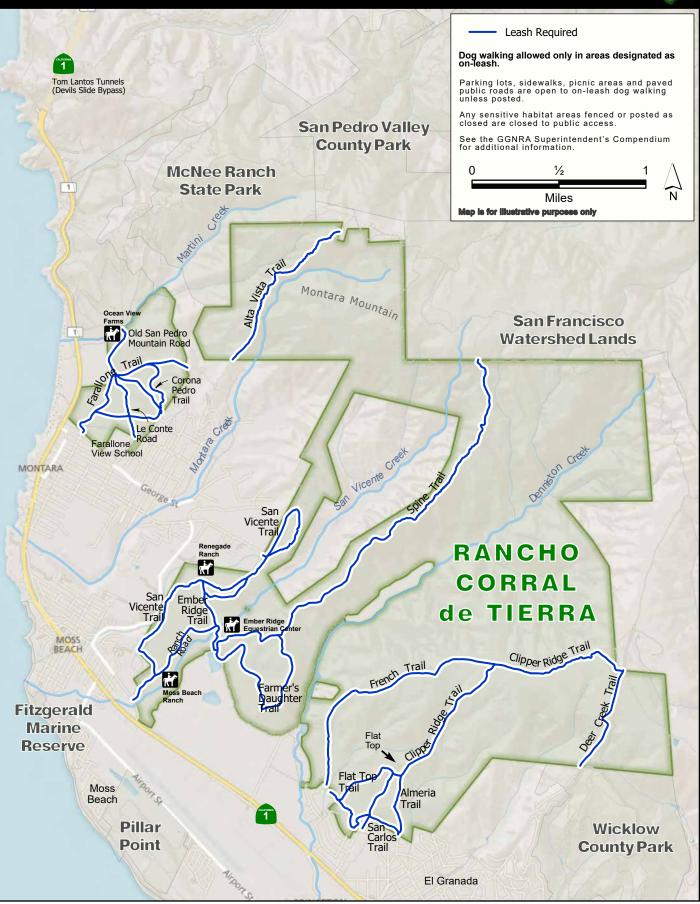


Exhibit 40 Regulations for Horses and Pack Animals Southern Marin



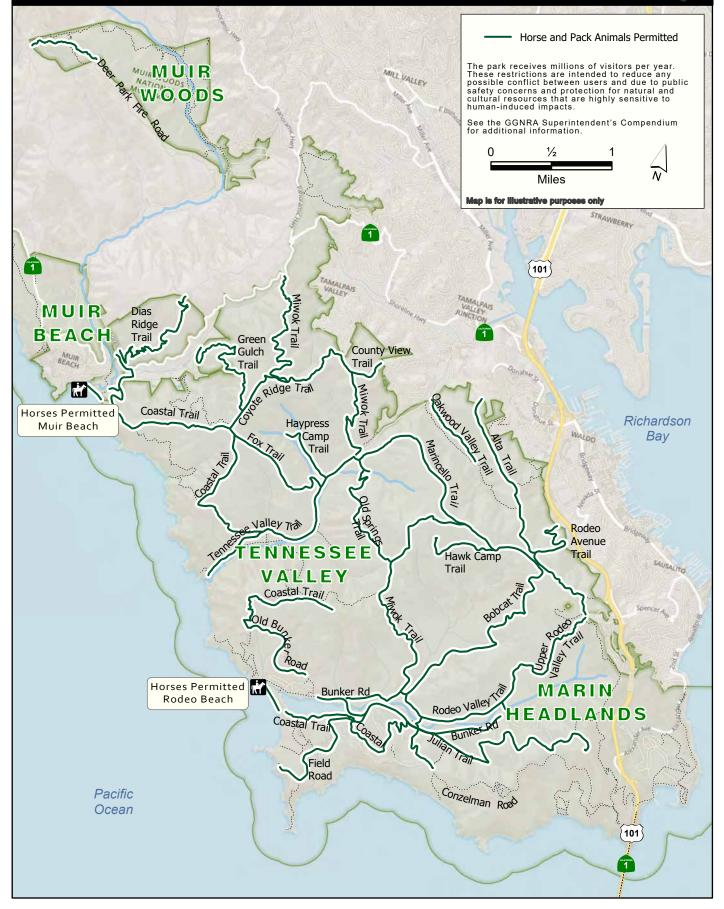
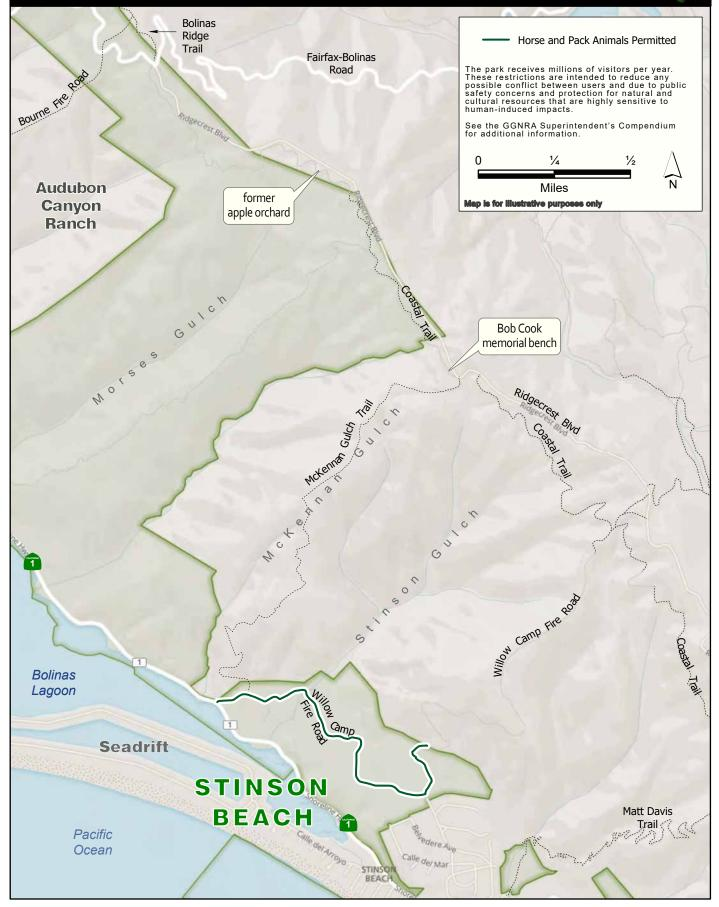


Exhibit 41 Regulations for Horses and Pack Animals Northern Marin



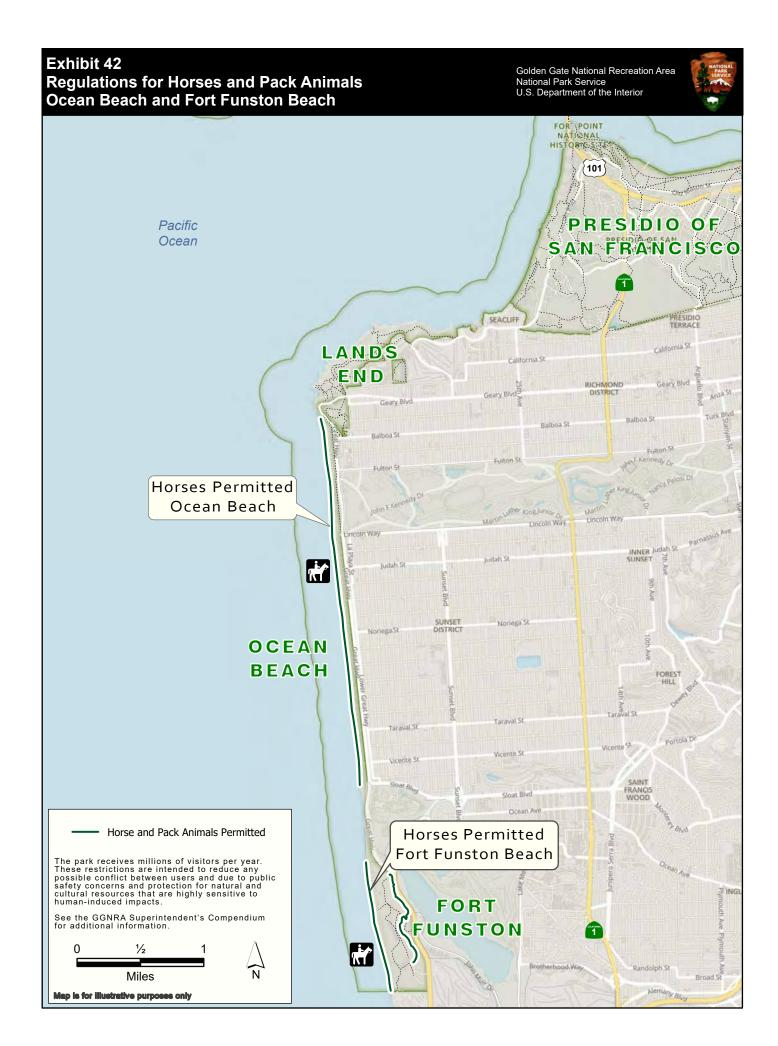


Exhibit 43 Regulations for Horses and Pack Animals Milagra Ridge, Mori Point and Sweeney Ridge

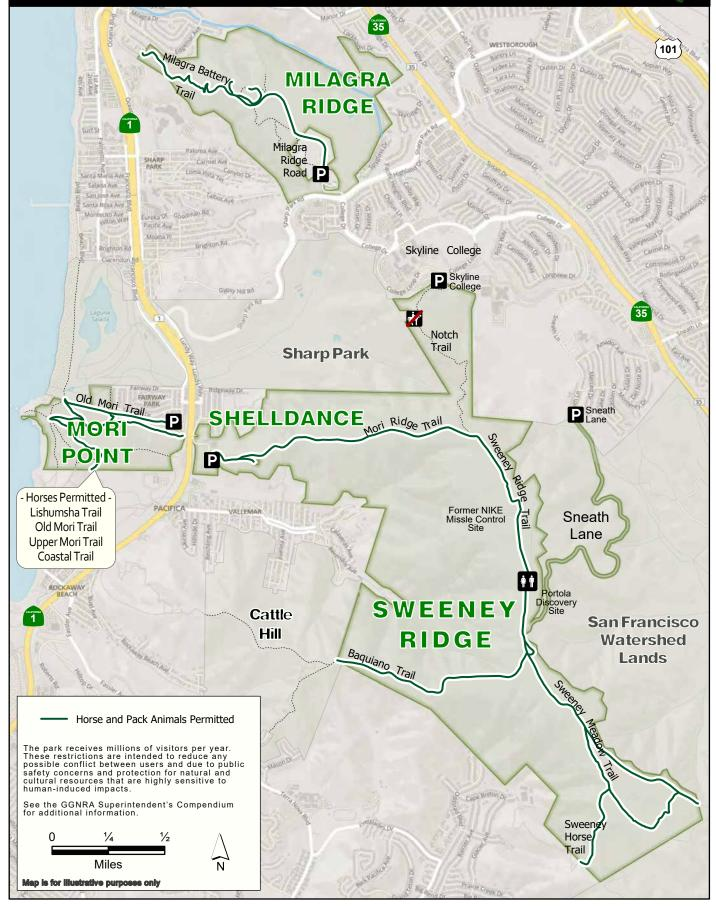


Exhibit 44 Regulations for Horses and Pack Animals Rancho Corral de Tierra



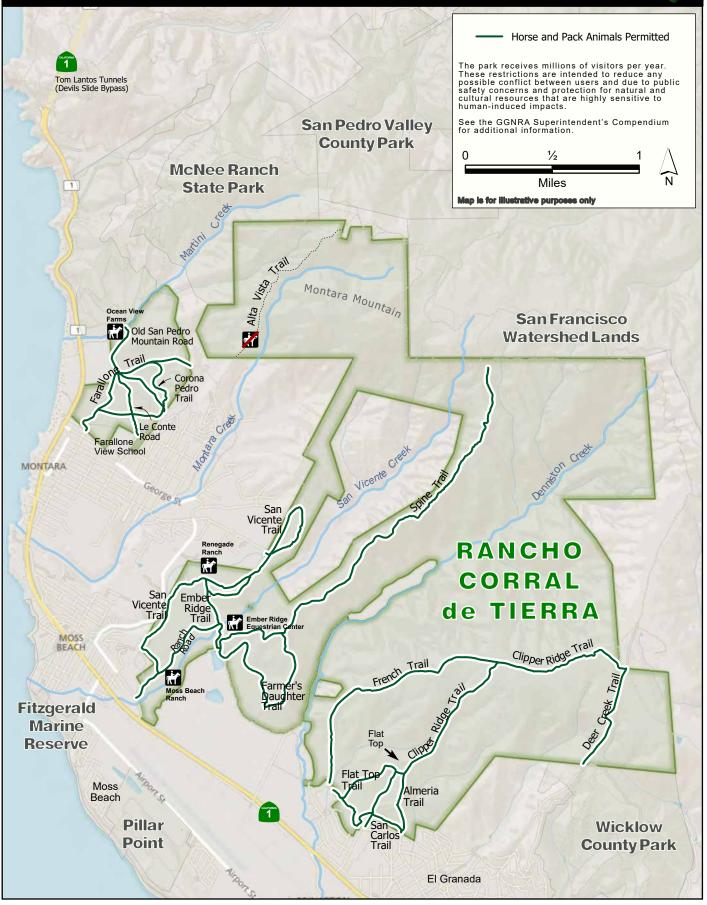


Exhibit 45 Regulations for Horses and Pack Animals Phleger Estate



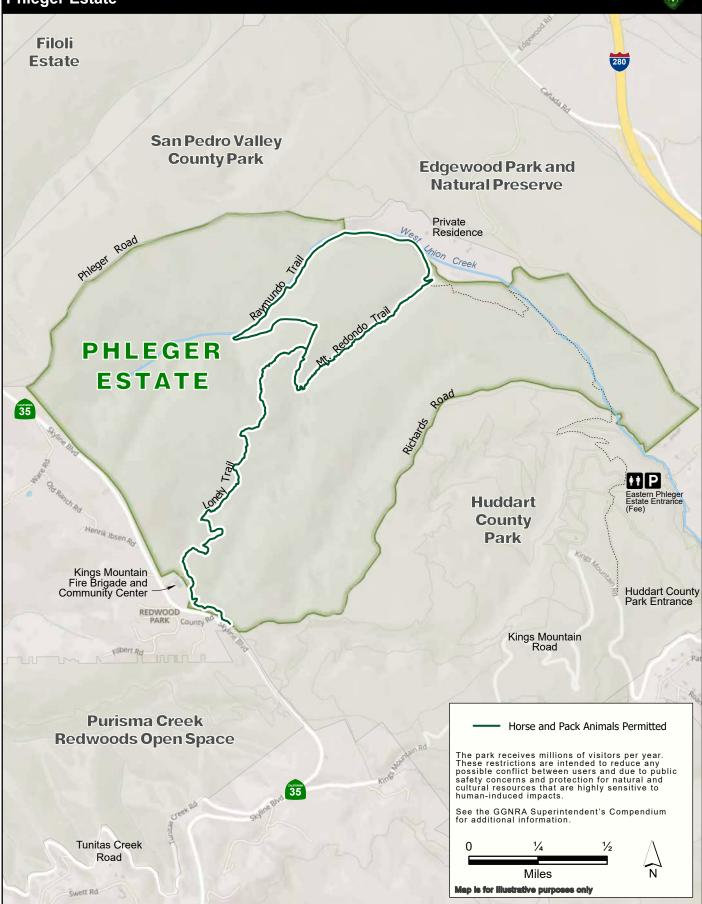


Exhibit 46 First Amendment Area Fort Point & Crissy Field



Exhibit 47 First Amendment Area Fort Baker



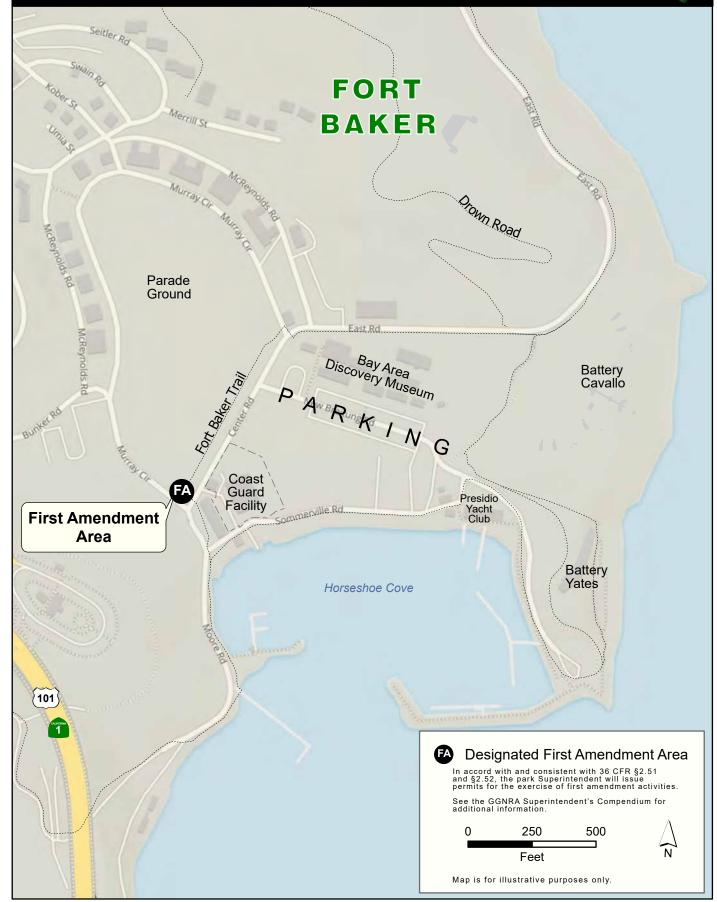
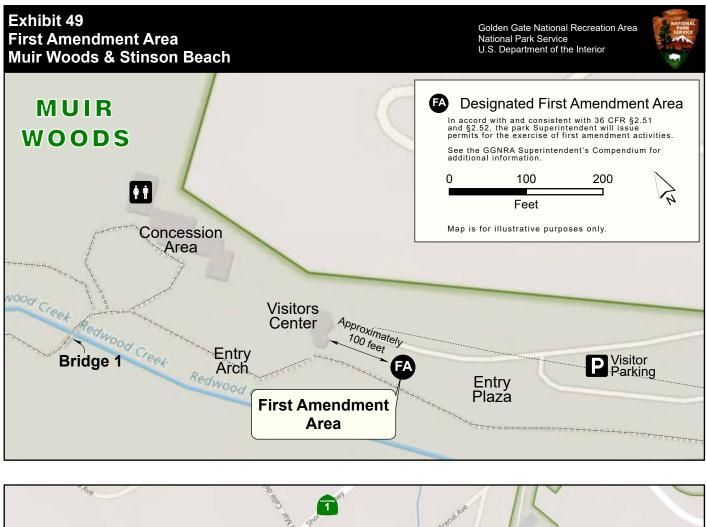


Exhibit 48 First Amendment Area Fort Mason









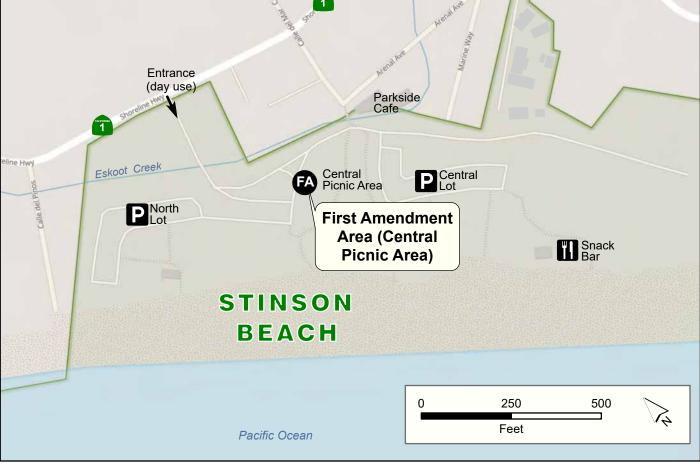


Exhibit 50 Regulations for Bicycles Southern Marin





Exhibit 51 Regulations for Bicycles Northern Marin





Exhibit 52 Regulations for Bicycles Baker Beach and Crissy Field





Exhibit 53 Regulations for Bicycles Fort Mason

Golden Gate National Recreation Area National Park Service U.S. Department of the Interior

NATIONAL PARK SERVICE

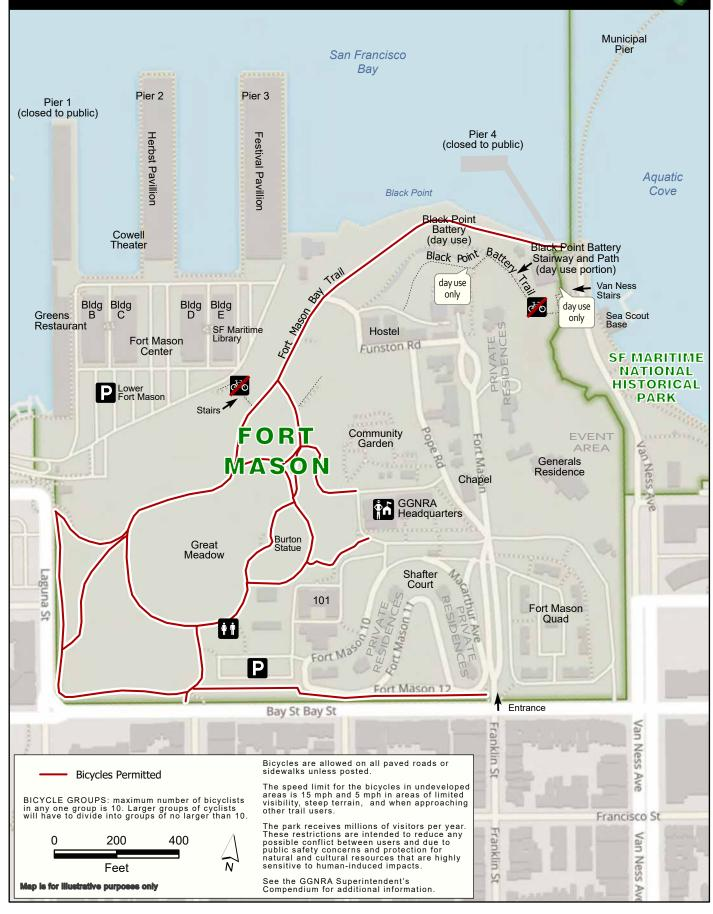


Exhibit 54 Regulations for Bicycles Lands End and Fort Funston

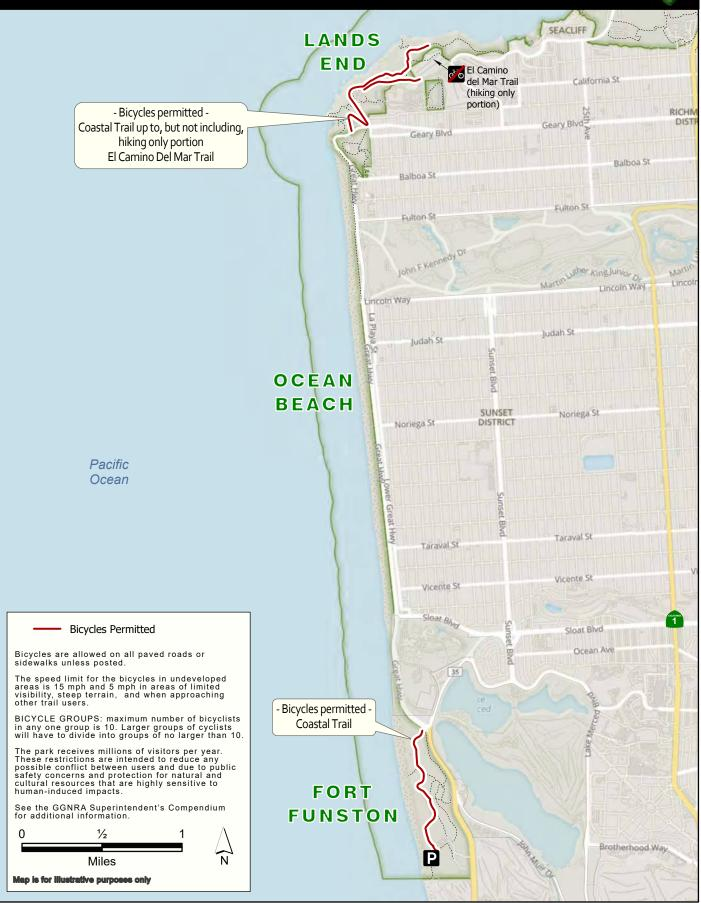


Exhibit 55 Regulations for Bicycles Milagra Ridge, Mori Point and Sweeney Ridge

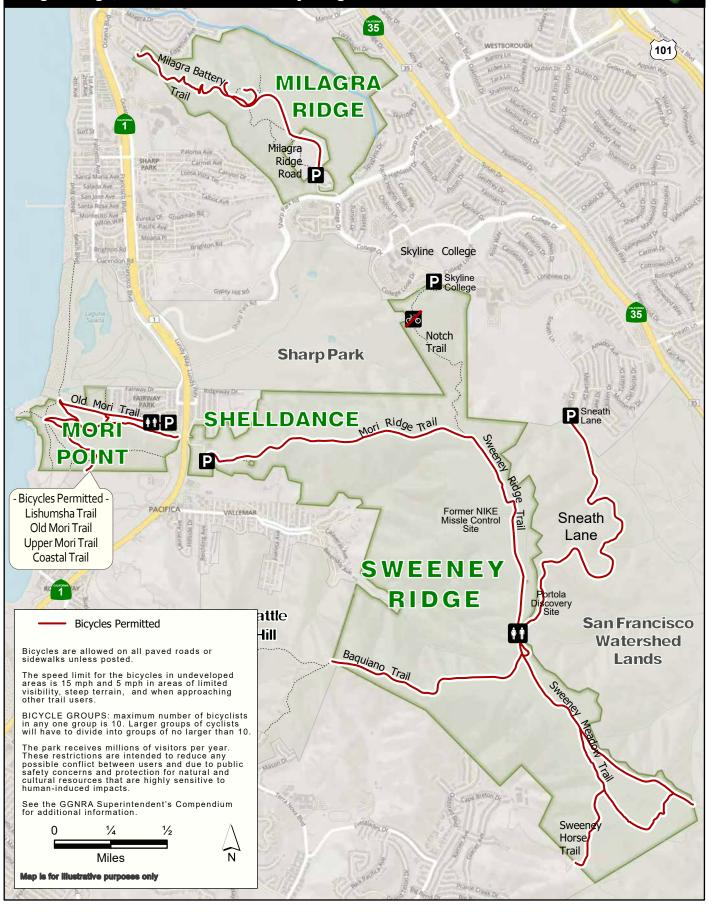


Exhibit 56 Regulations for Bicycles Rancho Corral de Tierra



